

# 160 ACRES FARMLAND

The land is located from Delmont, SD, Northwest Corner, go 1 West and 3 ½ North Will be sold online at WiemanBid2Buy.com



Tuesday, November 10th at 10:30 AM



## 160 ACRES DOUGLAS COUNTY FARMLAND AT ONLINE ONLY AUCTION

We will offer the following land at online only auction on WiemanBid2Buy.com The land is located from Delmont, SD, Northwest Corner, go 1 West and 3 ½ North on

## TUESDAY, NOVEMBER 10<sup>TH</sup> BIDDING STARTS CLOSING AT 10:30 AM

The real estate consists of 160 acres (more or less) of unimproved farmland. The FSA Office reports that it has 109.24 acres tillable and the balance in pasture, low ground and trees. The predominate soil types are Clarno-Ethan-Bonilla Loam, Delmont-Enet Loam, Bon Loam, Delmont-Talmo Loam and Clarno-Ethan-Prosper Loam and it has a soil productivity index rating of 63.8. The land lays level to gently rolling. The pasture land has a stock dam in it. The pasture could possibly be tilled which would make this tract nearly all tillable. The annual real estate taxes are \$2909.86. We invite you to view this tract at your convenience. For Buyer's info packet, visit our website at www.wiemanauction.com or call 1-800-251-3111 and we will send one to you. To bid on this tract, visit www.wiemanbid2buy.com

Auctioneers will be present on auction day on the property to assist buyers with bidding.

Legal: The NW ¼ of Section 9-98-62, Douglas County, South Dakota

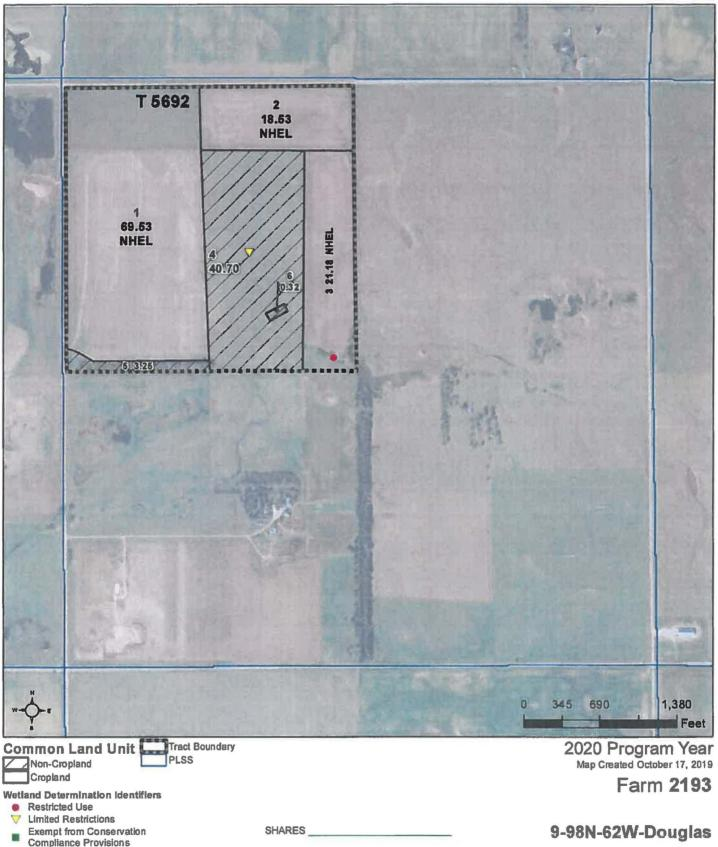
**Terms:** Cash sale with a 10% nonrefundable downpayment made within 24 hours of the close of auction and the balance on January 15, 2021. Buyer must make downpayment and sign documents at the office of Keith Goehring, Attorney At Law in Parkston SD. 605-928-3356. A Warranty Deed will be provided. Title Insurance will be utilized with cost split 50/50 between buyer and seller. Possession granted upon final settlement for 2021 crop year. All taxes for 2020 and prior years are paid by seller. Sold subject to confirmation by the owners. Wieman Land & Auction Co. Inc. is representing the sellers in this transaction.

### DAVE GOEHRING - CARLA BECK - PATTI GOEHRING, OWNERS

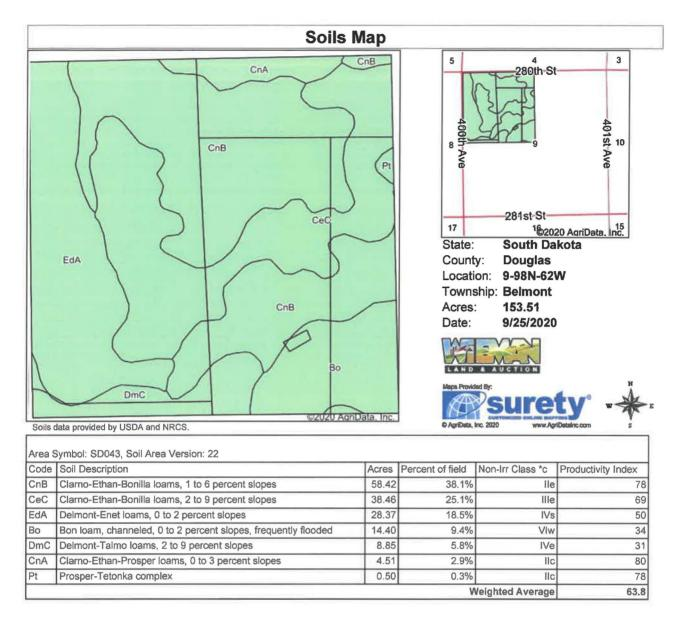
Wieman Land & Auction Co., Inc. Marion SD 800-251-3111 Rich, Kevin, Mike, Ryan & Derek Wieman and Nathan Timmermans, RE Brokers and Auctioneers Keith Goehring Attorney At Law Parkston SD 605-928-3356 Closing Agent USDA United States Department o

## Agriculture Douglas County, South Dakota

#### ALL CORN IS YELLOW ALL SOYBEANS ARE COMMON ALL FIELDS ARE NON-IRRIGATED UNLESS MARKED ALL CROPS ARE FOR GRAIN UNLESS MARKED



United States Department of Agriculture (USDA) Farm Service Agency (FSA) maps are for FSA Program administration only. This map does not represent a legal survey or reflect actual ownership; rather it depicts the information provided directly from the producer and/or National Agricultural Imagery Program (NAIP) imagery. The producer accepts the data 'as is' and assumes all risks associated with its use. USDA-FSA assumes no responsibility for actual or consequential damage incurred as a result of any user's reliance on this data outside FSA Programs. Wetland identifiers do not represent the size, shape, or specific determination of the area. Refer to your original determination (CPA-026 and attached maps) for exact boundaries and determinations or contact USDA Natural Resources Conservation Service (NRCS).



\*c: Using Capabilities Class Dominant Condition Aggregation Method

Soils data provided by USDA and NRCS.

### SOUTH DAKOTA

Form: FSA-156EZ

0.00

0.00



109.24

United States Department of Agriculture Farm Service Agency

See Page 2 for non-discriminatory Statements.

#### Abbreviated 156 Farm Record

State Conservation		ther ervation	Effective DCP Cropland	Double Cropped	MPL	EWP	DCP Ag. Rel Activity	Broken From Native Sod
153.51	1	09.24	109.24	0.00	0.00	0.00	. 0.00	0.00
Farm Land	Cro	opland	DCP Cropland	WBP	WRP	CRP	GRP	Sugarcane
and the second second	1.25			Tract Land Da	<b>nta</b>			S. Sec. 1
Recon ID	:	None						
Other Producers	:	None						
Owners	:		GOEHRING, PATRICIA GO	EHRING, CARLA B	ECK			
WL Violations	1	None						
Wetland Status	:		I determinations not comple	te				
HEL Status	:		No agricultural commodity p		ned fields			
<b>BIA Unit Range Num</b>	ber :							
ANSI Physical Locat	tion :	SOUTH	DAKOTA/DOUGLAS					
FSA Physical Locati	on :	SOUTH	DAKOTA/DOUGLAS					
Description	:	NW4 9-	98-62					
Tract Number		5692	人間の主要になった。					a solar
Trant Number		5602						

Crop Name	Base Acres	CCC-505 CRP Reduction Acres	PLC Yield	
Wheat	13.34	0.00	45	
Dats	27.63	0.00	63	
Com	46.18	0.00	95	
Soybeans	4.65	0.00	37	
OTAL	91.80	0.00		

0.00

0.00

0.00

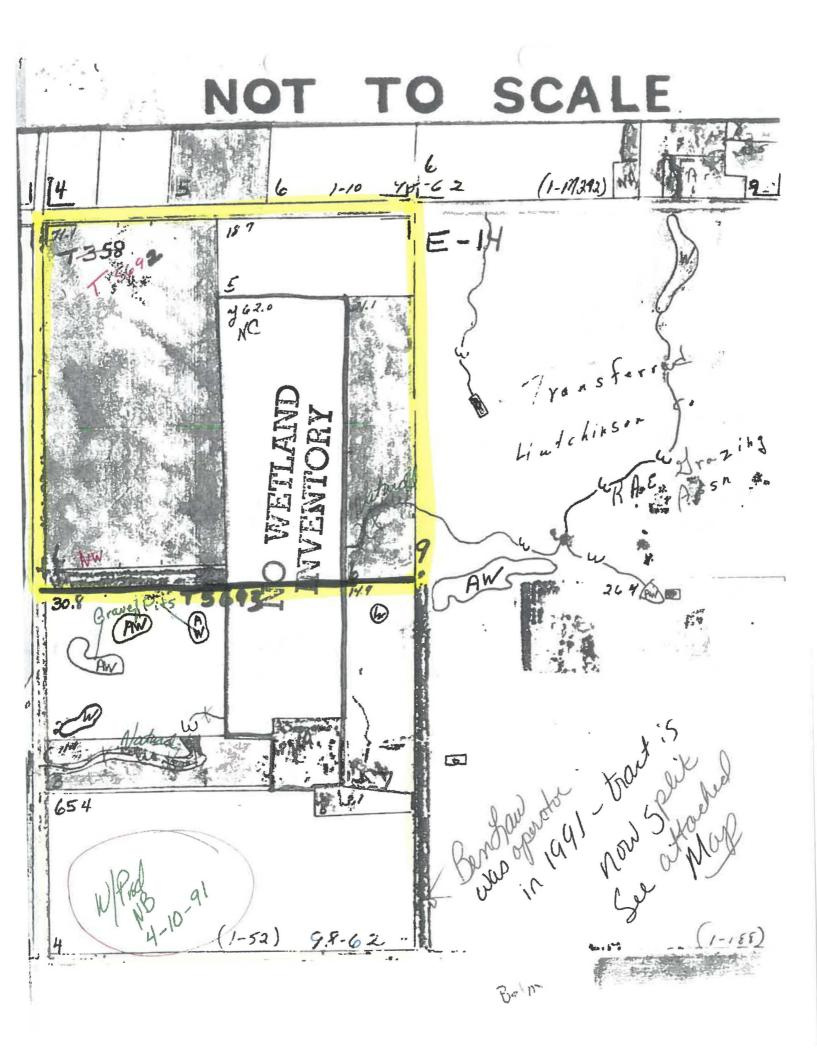
0.00

0.00

In accordance with Federal civil rights law and U.S. Department of Agriculture (USDA) civil rights regulations and policies, the USDA, its Agencies, offices, and employees, and institutions participating in or administering USDA programs are prohibited from discriminaling based on rate, color, national origin, religion, sex, gender identity (including gender expression), sexual orientation, disability, age, marital status, family/parental status, income derived from a public assistance program, political beliefs, or reprisal or relaliation for prior civil rights activity, in any program or activity conducted or funded by USDA (not all bases apply to all programs). Remedies and complaint filing deadlines vary by program or incident.

Persons with disabilities who require elternative means of communication for program information (e.g., Brailie, large print, audiotape, American Sign Language, etc.) should contect the responsible Agency or USDA's TARGET Center at (202) 720-2600 (voice and TTY) ar contact USDA through the Federal Relay Service at (800) 877-8339. Additionally, program information may be made evaluable in languages other than English

To file a program discrimination complete the USDA Program Discrimination Complaint Form, AD-3027, found online at <a href="http://www.ascr.usda.gov/complaint\_filing\_cust.html">http://www.ascr.usda.gov/complaint\_filing\_cust.html</a> and al any USDA office or write a letter addressed to USDA and provide in the letter all of the information requested in the form. To request a copy of the complaint form, call (866) 632-8992. Submit your completed form or letter to USDA by: (1) meli: U.S. Department of Agriculture Office of the Assistant Secretary for Civil Rights 1400 Independence Avenue, SW Washington, D.C. 20250-9410; (2) fax: (202) 690-7442; or (3) e-mail program.intake@usda.gov. USDA is an equal opportunity provider, employer, and lender.

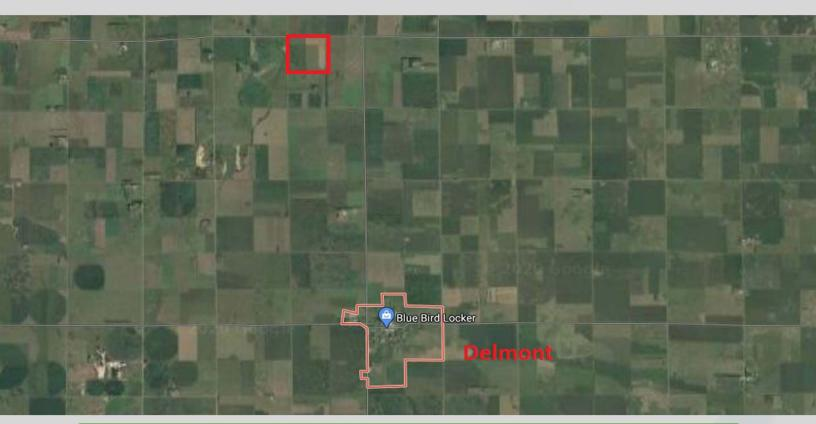


## Notes



## 160 ACRES FARMLAND

The land is located from Delmont, SD, Northwest Corner, go 1 West and 3 ½ North Will be sold online at WiemanBid2Buy.com



Cash sale with a 10% nonrefundable downpayment made within 24 hours of the close of auction and the balance on January 15, 2021. Buyer must make downpayment and sign documents at the office of Keith Goehring, Attorney At Law in Parkston SD. 605-928-3356. A Warranty Deed will be provided. Title Insurance will be utilized with cost split 50/50 between buyer and seller. Possession granted upon final settlement for 2021 crop year. All taxes for 2020 and prior years are paid by seller. Sold subject to confirmation by the owners. Wieman Land & Auction Co. Inc. is representing the sellers in this transaction.

Tuesday ember 10th at 10:30 AM



44628 SD HWY 44, MARION SD Wiemanauction.com

PHONE: 800-251-3111 FAX: 605-648-3102

"WE SELL THE EARTH AND EVERYTHING ON IT!"