Lincoln County, LAND AUGIDON

160 Acres

Wednesday **March 18th** at 10:30 A.M.

OWNERS:

Mark Kroger

44628 SD HWY 44, MARION SD WIEMANAUCTION.COM

LAND & AUCTION

PHONE: 800-251-3111 FAX: 605-648-3102

"WE SELL THE EARTH AND EVERYTHING ON IT!"

160 ACRES OF TILLABLE & PASTURE GRANT TOWNSHIP - LINCOLN COUNTY LAND PLUS 74.4 TILLABLE ACRES FOR CASH RENT AT AUCTION

WEDNESDAY, MARCH 18TH 10:30 AM

Here is an excellent opportunity to acquire a combination of 160 acres of tillable & pasture land with a nice grain bin site located in a tightly held area of Lincoln County. There are approx. 95 tillable acres along with 50+ acres of pasture that are ready to be farmed and grazed in 2020. This farm has good soils and would make an excellent addition to any producer, cattleman, or investor.

Property Location: From Lennox, SD on Hwy 17 go approx. 5 miles south to the Intersection of Hwy 17 & 284th St, then go ½ mile west. Watch for signs!

NOTE: Auction will be held in the Wieman Auction Facility on Hwy 44 near Marion, SD.

TRACT #1 - 23.38 ACRES +/- of Tillable Land including a 32,000 Bushel Bin

- This tract has approx. 21 acres tillable with the balance of this land in the bin site.
- This property includes a Superior 32,000-bushel dryer bin built in 2009.
- Predominant soil types are Chancellor-Wakonda- Tetonka complex and Wentworth-Chancellor silty clay loams that carry a productivity index of 76.8.

Legal: Tract 1 of Kroger Addition, an addition in the SW ¹/₄ in Section 29-98-51, Lincoln County, SD.

TRACT #2 - 53.91 ACRES +/- of Pasture Land

- Predominant soil types are Worthing silty clay loams, Chancellor-Wakonda- Tetonka complex, and Wentworth-Chancellor silty clay loams that carry a productivity index of 53.3
- Improvements include the old Sunnyside Country School building with a small addition for cattle and equipment. This tract also includes an 80' working well for servicing the pasture.

- This tract would make a nice addition to for any cattle producer or horse enthusiasts! **Legal:** Tract 2 of Kroger Addition, an addition in the SW ¹/₄ in Section 29-98-51, Lincoln County, SD.

TRACT #3 - 83 ACRES +/- of Tillable Land

- This tract has approx. 82.9 acres tillable with 9.5 acres enrolled in CRP at \$294/acre until 9/30/26.
- Predominant soil types are Chancellor-Wakonda- Tetonka complex and Wentworth-Chancellor silty clay loams, that carry a productivity index of 72.3.

Legal: Tract 3 of Kroger Addition, an addition in the SW ¹/₄ in Section 29-98-51, Lincoln County, SD.

<u>TRACT #4 – 160 ACRES</u>

- Combination of Tracts 1, 2, & 3.
- The current assessed value is \$418,192 and 2019 RE taxes are \$4,488.10
- Lennox School District 41-4

TERMS: Cash Sale with a 10% nonrefundable down payment on Sale Day and the balance on or before May 1, 2020. A warranty deed will be provided. Title insurance will be utilized with the cost of Owner's Policy split 50/50 between buyer and seller. Buyer will receive full possession for the 2020 Crop Year. Buyer to pay all 2020 real estate taxes due in 2021. Closing fee will be split 50/50 between buyer and seller. Property sold subject to filing the proposed survey plat if property is sold in separate tracts. Seller to pay all survey costs. Sold subject to the owner's confirmation and any easement of record – Come prepared to buy! Wieman Land & Auction Co., Inc. is representing the seller in this transaction.

BONUS - TRACT #5 - 74.4 ACRES OF TILLABLE LAND FOR CASH RENT

- This tract consists of 74.4 acres of all tillable land with a soil rating of 84.2!
- This is a 1-year sub-lease for the 2020 crop year. The successful bidder/tenant will have the right to renegotiate with the landowner, Patty Kroger, on a go forward basis.
- This tract was planted to soybeans in 2019. Bean stubble was worked in the fall of 2019.
- 100% payment made on sale day with immediate possession for the 2020 crop year.

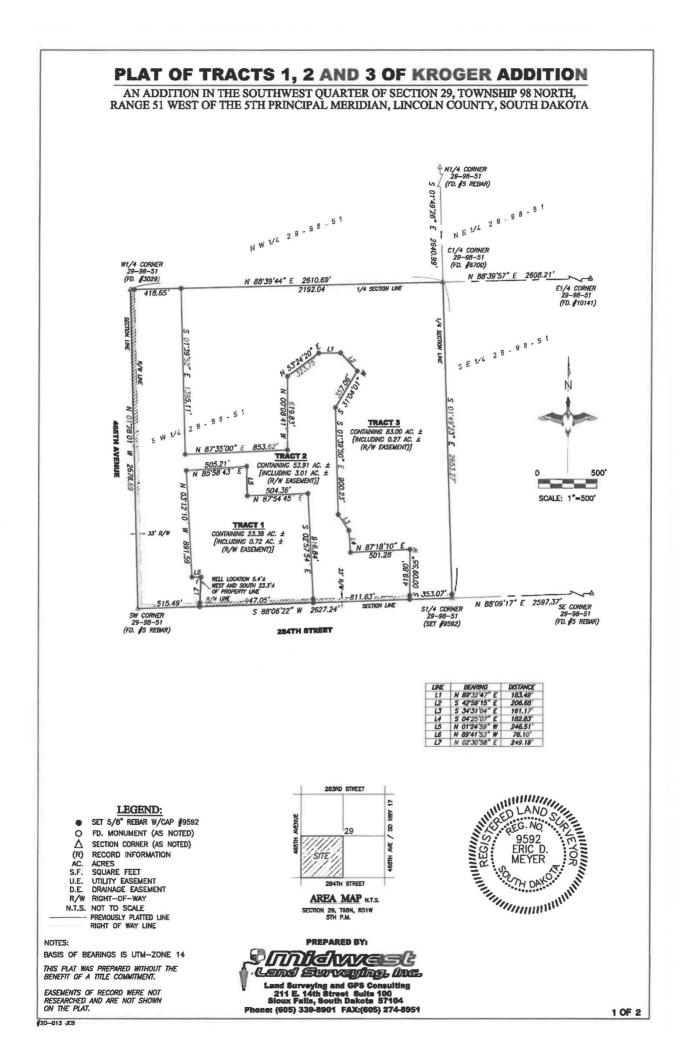
Legal: The N ¹/₂ NW ¹/₄ in 29-98-51, Lincoln County, SD.

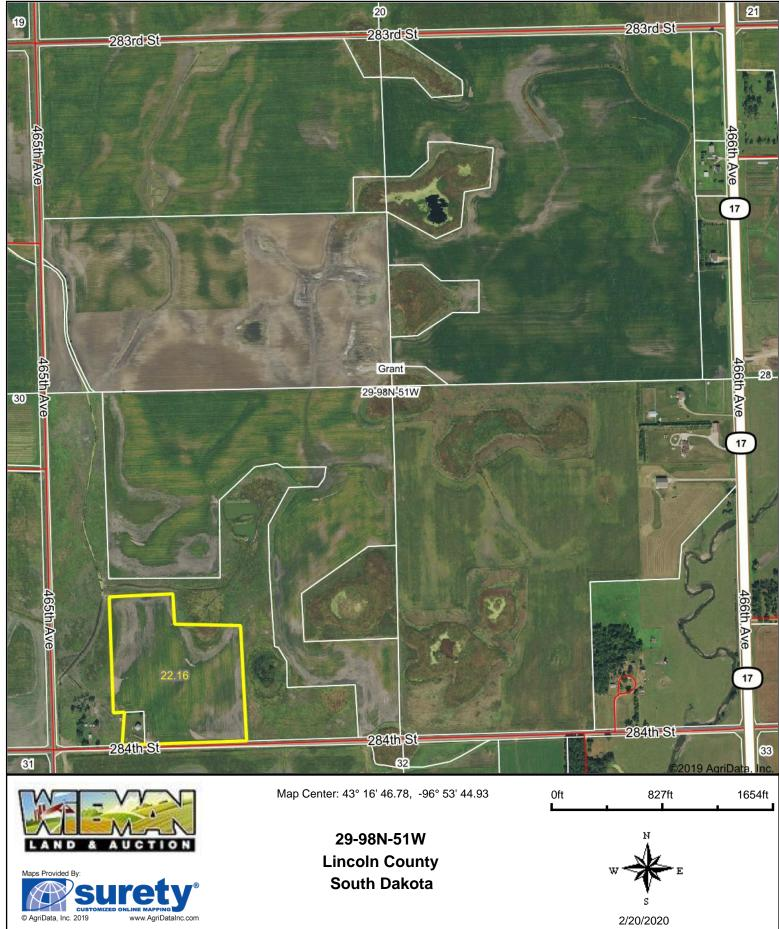
We invite you to view these parcels of land at your convenience. Feel free to drive out and around the property. For an information packet, go to <u>www.wiemanauction.com</u> or contact auctioneers for more details.

NOTE: Auction will be held in the Wieman Auction Facility near Marion, SD. Come prepared to buy!

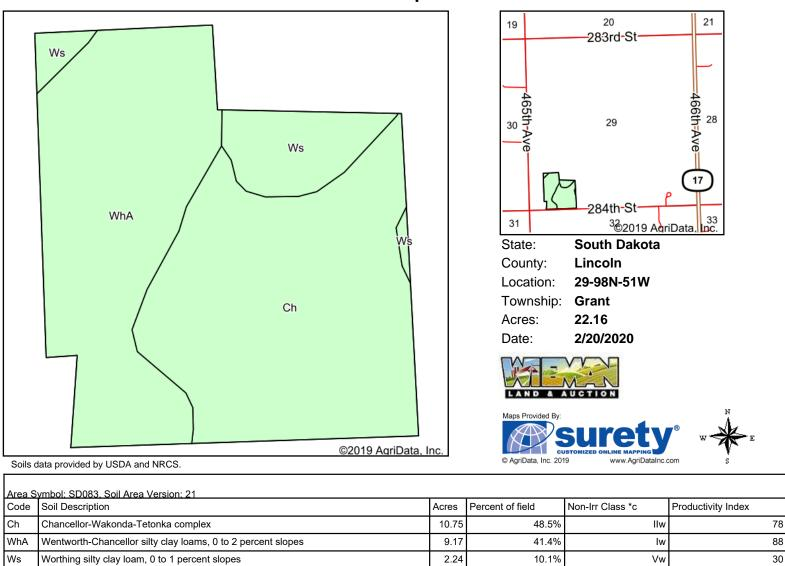
MARK KROGER - OWNER

Wieman Land & Auction Co., Inc. 800-251-3111 Marion SD Rich, Kevin, Mike, Derek, & Ryan Wieman Nathan Timmermans, & Ron Leitheiser – Land Brokers www.wiemanauction.com



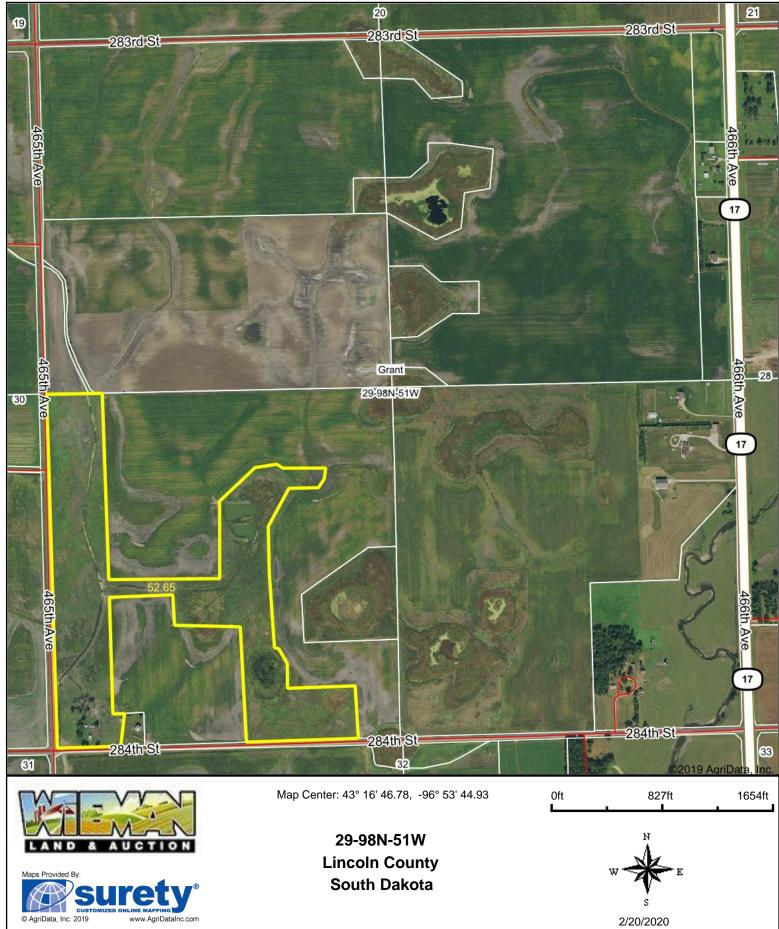


Soils Map

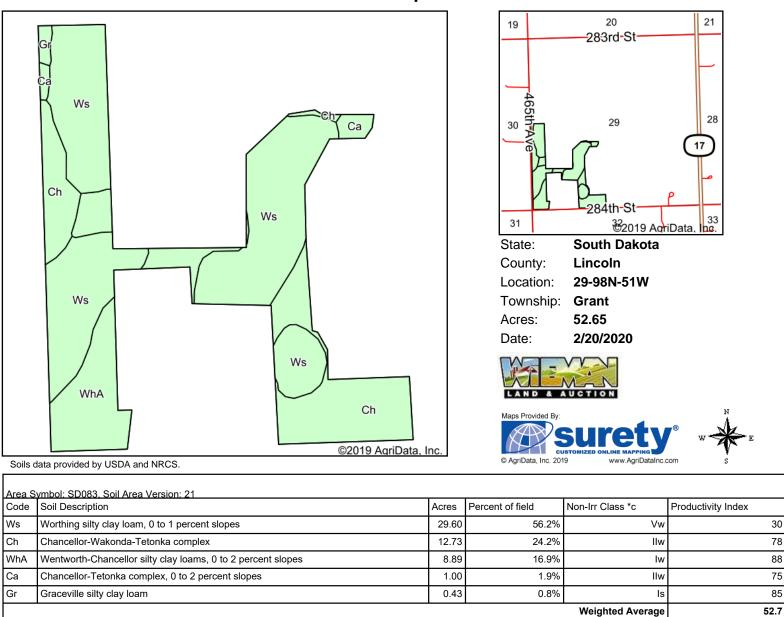


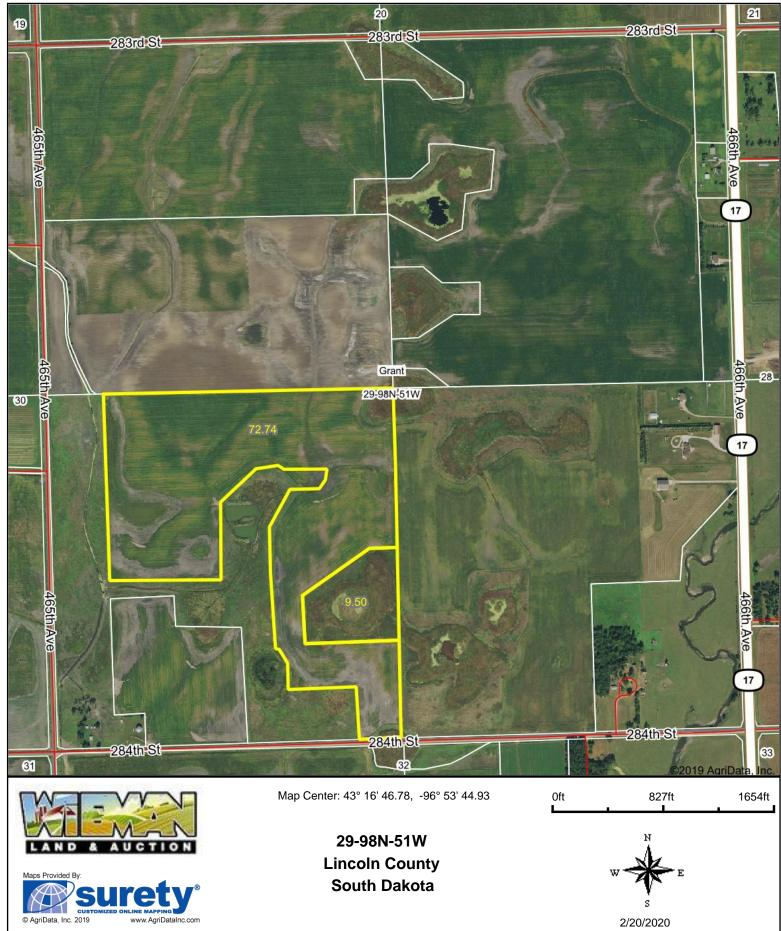
Weighted Average

77.3

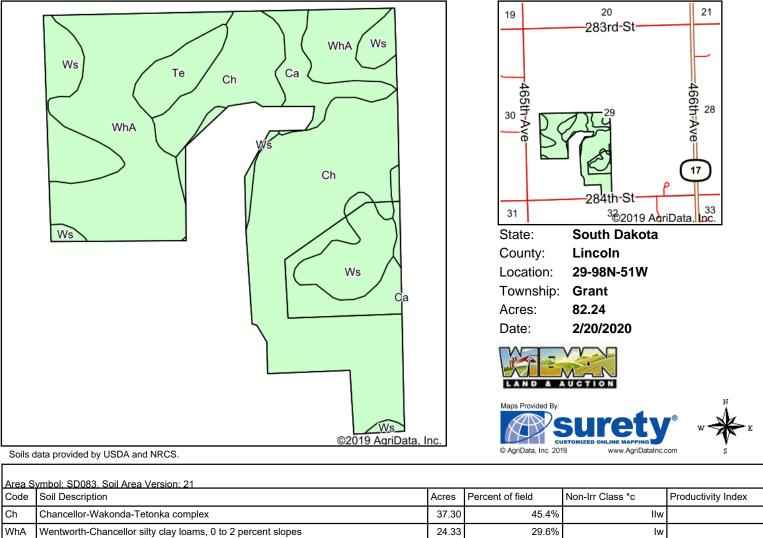


Soils Map





Soils Map



[Weighted Average	
[Те	Tetonka silt loam, 0 to 2 percent slopes, frequently ponded	3.48	4.2%	IVw	
[Ca	Chancellor-Tetonka complex, 0 to 2 percent slopes	3.93	4.8%	llw	
[Ws	Worthing silty clay loam, 0 to 1 percent slopes	13.20	16.1%	Vw	
L						



PLSS: 29_98N_51W Farm: 7366

Program Year 2019 Wetland Determination Identifiers ● Restricted Use ✓ Limited Restrictions ■ Exempt from Conservation Compliance Provisions Common Land Units

777

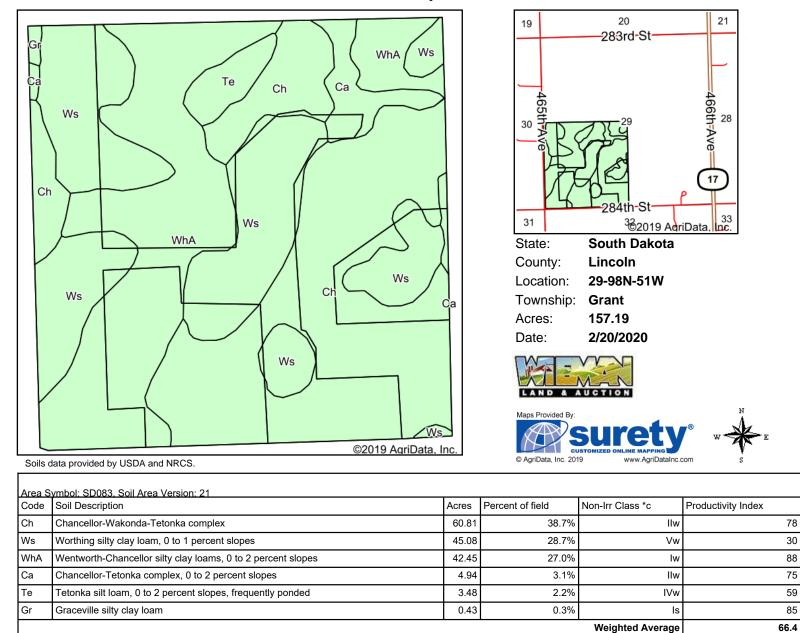
Non Cropland


United States Department of Agriculture (USDA) Farm Service Agency (FSA) maps are for FSA Program administration only. This map does not represent a legal survey or reflect actual ownership; rather it depicts the information provided by the producer and/or National Agricultural Imagery Program (NAIP). The producer accepts the data 'as is' and assumes all risks associated with its use. USDA - FSA assumes no responsibility for actual or consequential damage incurred as a result of any user's reliance on this data outside FSA Programs. Wetland indentifiers do not represent the size, shape or specific determination of the area. Refer to your original determination (CPA-026 and attached maps) for exact boundaries and determinations or contact NRCS.

2018 Ortho-Photography - Not to Scale

May 28, 2019

Soils Map






Certified Wetland Determination

Field Office: Canton FO Certified By: Eugene Preston Legal Desc: SW4 Section 29 98-51 Agency: USDA-NRCS Certified Date: 1-16-13 Tract: 1291







							FARM:	7366
South Dakota			U.S. D	epartment of A	Agriculture		Prepared:	1/2/20 11:18 AM
Lincoln			F	arm Service A	gency		Crop Year:	2020
Report ID: FSA	-156EZ		Abbrev	iated 156 Fa	rm Record		Page:	1 of 2
		d from the web farm a contained in the N					is data is not guaran	teed to be an accurate
Operator Name					Farm Ident	fier		Recon Number
	ted with Operato	or:						
	<u>k</u>							
ARC/PLC G/I/F	Eligibility: Eligib	le						
CRP Contract N	lumber(s): 1107	4		•				
Farmland	Cropland	DCP Cropland	WBP	WRP/EWP	CRP Croplar	nd GRF	Farm Status	
155.7	104.3	104.3	0.0	0.0	9.5	0.0	Active	ə 1
			-					
State Conservation	Other Conservation	Effective DCP Cropland	Double Cropped	MPL/FWP	Native Sod			
0.0	0.0	94.8	0.0	0.0	0.0			
				ARC/PLC				
PLC		ARC-CO	ARC-I		PLC-Default		-CO-Default	ARC-IC-Default
NONE		NONE	NONI	E	NONE		EAT, OATS , CORN	NONE
							SOYBN	
					0.0 505			1
rop	2 ···· ···	ise eage			CC-505 Reduction			
/HEAT	2.	87		35	0.0			
ATS	0.	82		56	0.0			
ORN	80	.92		127	0.0			
OYBEANS	4.	93		38	0.0			
otal Base Acre	s: 89	.54						
ract Number: 1	291 De:	scription SW4 29	98 51					
SA Physical Lo	ocation : Linco	ln, SD	ANSI F	Physical Locat	ion: Lincoln, SI)		
IA Range Unit	Number:							
EL Status: N	HEL: no agricultu	ral commodity pla	nted on undeten	mined fields				
etland Status:	Tract contain	s a wetland or fam	ned wetland					
WL Violations:	None							
			DCP				CRP	
Farmland	Crop		ropland	WBP	W	RP/EWP	Cropland	GRP
155.7	104	3	104.3 .	0.0		0.0	9.5	0.0
State Conservation	Oth Conser		ffective Cropland	Double Cropped	м	PL/FWP	Native Sod	
0.0	0.0		94.8	0.0		0.0	0.0	
2022			6 1993000 x			19 N	1	
Сгор		Base Acreage	PLC Yield					
	т		35					
WHEA	1	2.87	35	0.0				

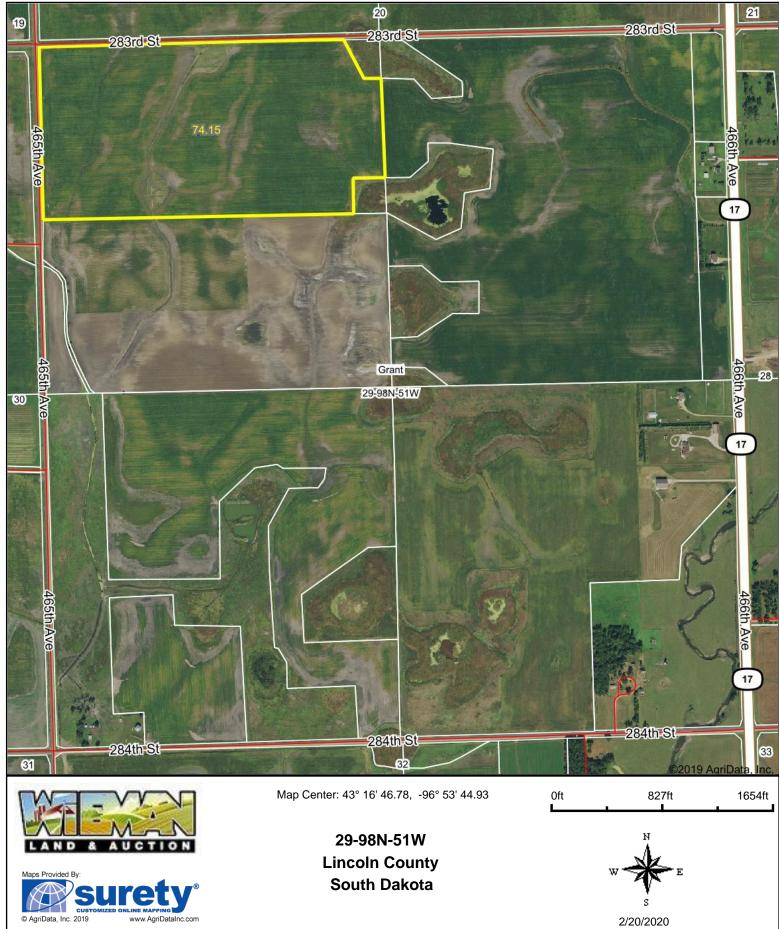
South Dakota	U.S. Department of Agriculture	Prepared: 1/2/20 11:18 AM
Lincoln	Farm Service Agency	Crop Year: 2020
Report ID: FSA-156EZ	Abbreviated 156 Farm Record	Page: 2 of 2

FARM: 7366

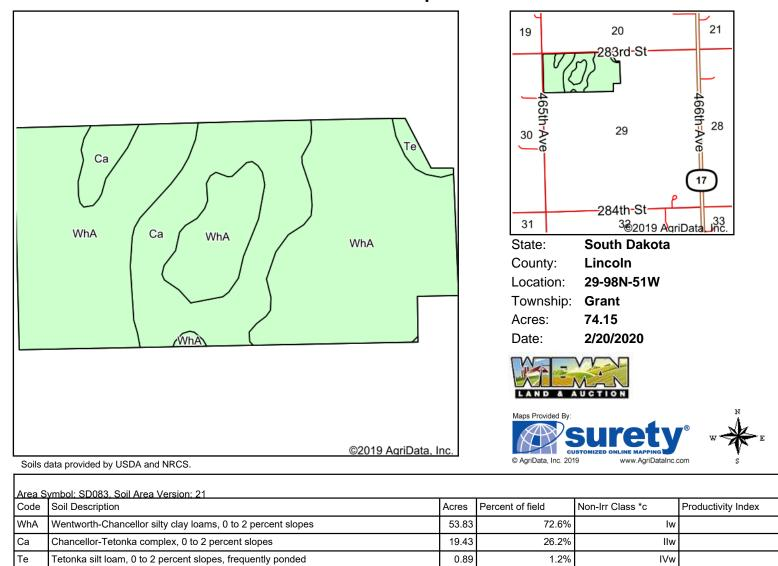
DISCLAIMER: This is data extracted from the web farm database. Because of potential messaging failures in MIDAS, this data is not guaranteed to be an accurate and complete representation of data contained in the MIDAS system, which is the system of record for Farm Records.

Сгор	Base Acreage	PLC Yield	CCC-505 CRP Reduction
OATS	0.82	56	0.0
CORN	80.92	127	0.0
SOYBEANS	4.93	38	0.0
Total Base Acres:	89.54		
Owners: KROGER, MARK ALL	EN		
Other Producers: None			

with the second second sector to a feature of the	Ô					Dare 1 of 1
This form is available electr CRP-1 U.S. DEI	ONICALLY.	DE	1 ST 8 (CO CODE & ADMIN.	2. SIGN-UP I	Page 1 of 1
	mmodity Credit Corporation		LOCAT		2. 51614-01-1	TOMOLIN
				46 083		48
CONSERVATION	RESERVE PROGRA	M CONTRACT	3. CONTE	074	4. ACRES FO	DR ENROLLMENT 9.50
7A. COUNTY OFFICE ADDRI LINCOLN COUNTY 801 E 5TH ST -	FARM SERVICE AC	GENCY	5. FARM	NUMBER 0007366	6. TRACT NU	JMBER(S) 001291
CANTON, SD 5701			8. OFFER GENERAL	C (Select one)	9. CONTRAC	T PERIOD TO: (MM-DD-YYYY)
7B. TELEPHONE NUMBER (nclude Area Code): (605) 987	-4332 x2	ENVIRONM		10,1.2011	0 9.30.2020
THIS CONTRACT is entered into Participant".) The Participant ag period from the date the Contrac such acreage and approved by th Contract, including the Appendix Participant acknowledges that a damages in an amount specified contained in this Form CRP-1 OF THE FOLLOWING FORMS:	rees to place the designated act t is executed by the CCC. The he CCC and the Participant. Act to this Contract, entitled Appen- copy of the Appendix for the app in the Appendix if the Participan and in the CRP-1 Appendix and CRP-1; CRP-1 Appendix and	reage into the Conserv Participant also agrees Iditionally, the Participi dix to CRP-1, Conserv Dicable sign-up period nt withdraws prior to C ad any addendum the any addendum there	vation Reserve Prog. s to implement on su ant and CCC agree I vation Reserve Prog. I has been provided ICC acceptance or re ereto. BY SIGNING to; CRP-2; CRP-2C	ram ("CRP") or other (ich designated acreag to comply with the term ram Contract (referred to such person. Such ejection. The terms a THIS CONTRACT PF ; or CRP-2G.	use set by CCC for the the Conservation F ns and conditions co. I to as "Appendix"). I person also agrees nd conditions of this RODUCERS ACKNO	ne stipulated contract Plan developed for Intained in this By signing below, the to pay such liquidated is contract are
10A. Rental Rate Per Acre	\$294.16	11. Identificati	on of CRP Land	(See Page 2 for ac	dditional space)	E. Total Estimated
10B. Annual Contract Paymen	t \$2,795	A. Tract No.	B. Field No.	C. Practice No.	D. Acres	Cost-Share
10C. First Year Payment	\$	0001291	0006	CP23A	5.50	165
(Item 10C applicable only to co the first year payment is prorate		0001291	0007	CP23A	4.00	120
12. PARTICIPANTS (If)	more than three individu	lals are signing	see Page 3.)			
A(1) PARTICIPANT'S NAME / MARK ALLEN KROG 28588 SD HIGHWA CANTON, SD 5701 B(1) PARTICIPANT'S NAME / C(1) PARTICIPANT'S NAME /	ER Y 11 3 - 6143 AND ADDRESS (<i>Zip Code</i>):	(2) SHARE 100.0 (2) SHARE (2) SHARE	(3) SIGNATI (3) SIGNATI % (3) SIGNATI	URE	(4) D/	ATE (<i>MM-DD-YYYY</i>) -7 - / 6 ATE (<i>MM-DD-YYYY</i>) ATE (<i>MM-DD-YYYY</i>)
-(.)	,		%			
13. CCC USE ONLY	A. SIGNATURE OF CC	C REPRESENTAT	IVE		· B. D/	TE (MM-DD-YYYY)
is 7 CFR Part 1410, the of 2014 (Pub. L. 113-79) information collected on authorized access to the Farm Records File (Auto ineligibility to participate This information collectio	is made in accordance with the P Commodity Credit Corporation Ch . The information will be used to this form may be disclosed to othe information by statute or regulation mated). Providing the requested in and receive benefits under the on is exempted from the Paperword criminal and civil fraud, privacy, st	arter Act, 15 U.S.C. 71- determine eligibility to p er Federal, State, Local on and/or as described i information is voluntary. Conservation Reserve f rk Reduction Act as spec	4 et seq.), the Food S articipate in and receir government agencies in applicable Routine I . However, failure to f Program. cified in the Agriculture	ecurity Act of 1985 (16 i ve benefits under the Cd , Tribal agencies, and n Uses identified in the Sy furnish the requested inn al Act of 2014 (Pub. L. 1	U.S.C. 3801 et seq.), a onservation Reserve F iongovernmental entiti stem of Records Notic formation will result in 113-79, Title I, Subtitle	Ind the Agricultural Act Program. The est hat have been be for USDA/FSA-2, a determination of F, Administration). The
COUNTY FSA OFFICE, The U.S. Department of Agriculture disability, sex, gender identity, religi income is derived from any public a prohibited bases will apply to all pro- alternative means of communication Individuals who are deaf, hard of he (800) 877-8339 or (800) 845-6138 ((USDA) prohibits discrimination a on, reprisal, and where applicable ssistance program, or protected g grams and/or employment activiti for program information (e.g., Br aring, or have speech disabilities	gainst its customers, en , political beliefs, marita enetic information in em ss.) Persons with disab aille, large print, audiota	nployees, and applican I status, familial or par ployment or in any pro- ilities, who wish to file pe, etc.) please conta	nts for employment on t rental status, sexual orie ogram or activity conduc a program complaint, w ct USDA's TARGET Ce	he basis of race, color entation, or all or part o cted or funded by the l vrite to the address be enter at (202) 720-260	, national origin, age, of an individual's Department. (Not all low or if you require D (voice and TDD).
If you wish to file a Civil Rights prog http://www.ascr.usda.gov/compla requested in the form. Send your co Washington, D.C. 20250-9410, by f	ram complaint of discrimination, c Int_filing_cust.html, or at any U mpleted complaint form or letter b	SDA office, or call (866) by mail to U.S. Departme	632-9992 to request i ent of Agriculture, Dire	the form. You may also ector, Office of Adjudical	write a letter containii lion, 1400 Independen	
Original -	County Office Copy		Owner's Copy		Opera	ator's Copy



Soils Map



88

75

59

84.2

Weighted Average



USDA United States Department of Agriculture Farm Service Agency

Lincoln County, SD

1 inch equals 696 feet

October 11, 2016

Wetland Determination Identifiers

- Restricted Use
- V Limited Restrictions
- Exempt from Conservation Compliance Provisions

Common Land Units

11/1/ Non Cropland

United States Department of Agriculture (USDA) Farm Service Agency (FSA) maps are for FSA Program administration only. This map does not represent a legal survey or reflect actual ownership; rather it depicts the information provided by the producer and/or National Agricultural Imagery Program (NAIP). The producer accepts the data 'as is' and assumes all risks associated with its use. USDA - FSA assumes no responsibility for actual or consequential damage incurred as a result of any user's reliance on this data outside FSA Programs. Wetland indentifiers do not represent the size, shape or specific determination of the area. Refer to your original determination (CPA-026 and attached maps) for exact boundaries and determinations or contact NRCS.

Farm:

PLSS: 29_98N_51W

7234

Certified Wetland Determination

Field Office: Canton FO


Certified By: Wayne Bachman

Legal Desc: N2NW4 Section 29 98-51

Agency: USDA-NRCS Certified Date: 9-14-05 Tract: 4903







							FARM:	7234
South Dakota			U.Ş. D	epartment of A	griculture		Prepared:	1/28/20 10:27 AM
Lincoln			F	arm Service A	gency		Crop Year:	2020
Report ID: FS/	A-156EZ		Abbrev	iated 156 Fa	rm Record		Page:	1 of 2
					nessaging failures in i n of record for Farm Re		is not guarante	ed to be an accurate
Operator Name					Farm Identifier		R	lecon Number
KROGER, MAR	KALLEN							
Farms Associa	ted with Operato	r:						
ARC/PLC G/I/F	Eligibility: Eligib	le						
CRP Contract	Number(s): 11040	0						
Farmland	Cropland	DCP Cropland	WBP	WRP/EWP	CRP Cropland	GRP	Farm Status	Number of Tracts
77.0	77.0	77.0	0.0	0.0	2.6	0.0	Active	1
State Conservation	Other Conservation	Effective DCP Cropland	Double Cropped	MPL/FWP	Native Sod			
0.0	0.0	74.4	0.0	0.0	0.0			
				ARC/PLC				
PLC	:	ARC-CO	ARC-I	C	PLC-Default	ARC-CO-D	efault	ARC-IC-Default
NON	E	NONE	NON	E	NONE	WHEAT, O CORN SOYBI	L Č	NONE
	Ва	se	F	PLC C	CC-505			
Сгор	Acre	eage	Y	'ield CRP	Reduction			
VHEAT	2.	24		35	0.0			

CORN 63.31 0.0 127 SOYBEANS 3.86 38 0.0 Total Base Acres: 70.05 Description N2 NW4 29 98 51

56

Tract Number: 4903

OATS

Lincoln, SD FSA Physical Location :

0.64

ANSI Physical Location: Lincoln, SD

0.0

BIA Range Unit Number:

HEL Status: NHEL: no agricultural commodity planted on undetermined fields

Wetland Status: Tract contains a wetland or farmed wetland

WL Violations: None

		DCP			CRP	
Farmland	Cropland	Cropland	WBP	WRP/EWP	Cropland	GRP
77.0	77.0	77.0	0.0	0.0	2.6	0.0
State Conservation	Other Conservation	Effective DCP Cropland	Double Cropped	MPL/FWP	Native Sod	
0.0	0.0	74.4	0.0	0.0	0.0	

Сгор	Base	PLC	CCC-505
	Acreage	Yield	CRP Reduction
WHEAT	2.24	35	0.0

		FARM: 7	7234
South Dakota	U.S. Department of Agriculture	Prepared: 1	1/28/20 10:27 AM
Lincoln	Farm Service Agency	Crop Year: 2	2020
Report ID: FSA-156EZ	Abbreviated 156 Farm Record	Page: 2	2 of 2

DISCLAIMER: This is data extracted from the web farm database. Because of potential messaging failures in MIDAS, this data is not guaranteed to be an accurate and complete representation of data contained in the MIDAS system, which is the system of record for Farm Records.

Сгор	Base Acreage	PLC Yield	CCC-505 CRP Reduction
OATS	0.64	56	0.0
CORN	63.31	127	0.0
SOYBEANS	3.86	38	0.0
Total Base Acres:	70.05		
KROGER, PATRICIA oducers: None			

Lincoln County

160 Acres

Cash Sale with a 10% nonrefundable down payment on Sale Day and the balance on or before May 1, 2020. A warranty deed will be provided. Title insurance will be utilized with the cost of Owner's Policy split 50/50 between buyer and seller. Buyer will receive full possession for the 2020 Crop Year. Buyer to pay all 2020 real estate taxes due in 2021. Closing fee will be split 50/50 between buyer and seller. Property sold subject to filing the proposed survey plat if property is sold in separate tracts. Seller to pay all survey costs. Sold subject to the owner's confirmation and any easement of record – Come prepared to buy! Wieman Land & Auction Co., Inc. is representing the seller in this transaction.

and the

nnox High S

Wednesda

Merchil:

at 10:30 A.M.



44628 SD HWY 44, MARION SD WIEMANAUCTION.COM

PHONE: 800-251-3111 FAX: 605-648-3102

"WE SELL THE EARTH AND EVERYTHING ON IT!"