
# **Turner County**

## 160 ACRES HURLEY TOWNSHIP

From Hurley, SD go 2 miles north to 281th St. and ½ mile west or from Parker, SD go approx. 6 miles south on SD Hwy 19 & ½ mile west.



Wednesday, October 14th at 10:30 AM





PO BOX 148
44628 SD HWY 44, MARION SD
PHONE: 800-251-3111
WEB: WIEMANAUCTION.COM

"WE SELL THE EARTH AND EVERYTHING ON IT!"

#### 160 ACRES OF HURLEY TOWNSHIP TURNER COUNTY TILLABLE LAND AT AUCTION

#### WEDNESDAY OCTOBER 14<sup>TH</sup> 10:30 AM

It is our privilege to offer this farm located just a ½ mile off SD Hwy 19 in Hurley Township. This land has been in the Sherard Family for over 100 years! The new buyer will have the right to farm this tract for the 2021 crop year. This tract would be a great addition for any farmer-operator, investor, or acreage seeker. Come check out the possibilities!

**LAND LOCATION:** From Hurley, SD go 2 miles north to 281<sup>th</sup> St. and ½ mile west or from Parker, SD go approx. 6 miles south on SD Hwy 19 & ½ mile west.

- FSA shows approx. 158 acres tillable with the balance in roadways.
- Soil Types are Clamo clay, Delmont-Enet loams, Dimo clay loam, & Arlo clay loams.
- This tract carries a weighted Productivity index average of 55.9
- According to the Turner County treasurer, the 2019 taxes due in 2020 are \$3,143
- Property is located in the Viborg-Hurley School District.

**LEGAL:** The SW ½ in Section 10-98N-53W, Turner County, SD.

**TERMS:** Cash Sale with 15% nonrefundable down payment on sale day and the balance due on or before December 18, 2020. A warranty deed will be provided. Title insurance will be utilized with the cost of an Owner's Policy split 50/50 between the buyer and seller. New buyer will receive full possession for the 2021 Crop Year. Seller will credit the buyer at closing for all 2020 RE Taxes due in 2021. New buyer to pay all subsequent taxes thereafter. Property is sold subject to any easement of record and a title commitment will be available to review upon request. Wieman Land & Auction Co., Inc. is representing the sellers in this transaction.

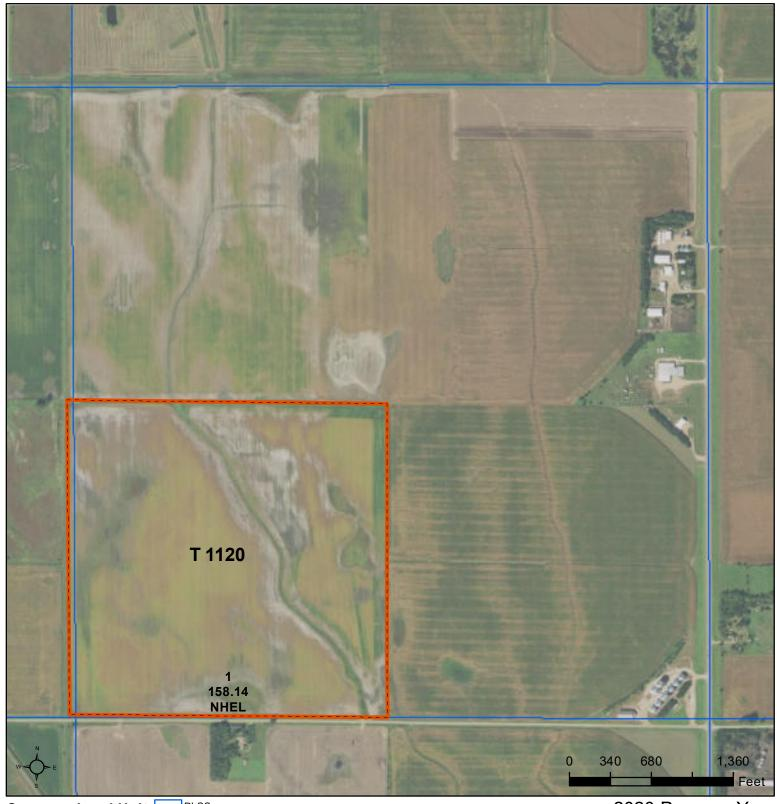
**Note:** If a land purchase is in your plans – please check out this great tract. We invite you to view this parcel of land at your convenience. For an information packet, go to <a href="https://www.wiemanauction.com">www.wiemanauction.com</a> or call our office at 800-251-3111. Auction will be held on the land near Hurley, SD. Come prepared to buy!

## **EVELYN SHERARD ESTATE Bonnie Sherard & Patricia Jacobson - Owners**

Wieman Land & Auction Co., Inc. 800-251-3111 Marion SD Rich, Kevin, Mike, Derek, & Ryan Wieman Nathan Timmermans, & Ron Leitheiser – Land Brokers www.wiemanauction.com Gary Ward Closing Attorney Viborg, SD 605-326-5282



### **Turner County, South Dakota**



**Common Land Unit** 

PLSS

Cropland

Tract Boundary

Wetland Determination Identifiers

Restricted Use

Limited Restrictions

Exempt from Conservation Compliance Provisions

2020 Program Year Map Created April 24, 2020

Farm **738** 

10-98N-53W-Turner

United States Department of Agriculture (USDA) Farm Service Agency (FSA) maps are for FSA Program administration only. This map does not represent a legal survey or reflect actual ownership; rather it depicts the information provided directly from the producer and/or National Agricultural Imagery Program (NAIP) imagery. The producer accepts the data 'as is' and assumes all risks associated with its use. USDA-FSA assumes no responsibility for actual or consequential damage incurred as a result of any user's reliance on this data outside FSA Programs. Wetland identifiers do not represent the size, shape, or specific determination of the area. Refer to your original determination (CPA-026 and attached maps) for exact boundaries and determinations or contact USDA Natural Resources Conservation Service (NRCS).

## Cellified Wetland Determination

Field Office: Parker FO Certified By: Merris Miller Legal Desc: SW4 10-98-53 Agency: USDA-NRCS Certified Date: 5/16/2011

**Tract: 1120** 





Wetland

FW Farmed Wetland Drained or modified & cropped prior to 12-23-1985, but still meets wetland criteria

580

870

**Prior Converted** 

**NW Non Wetland** 

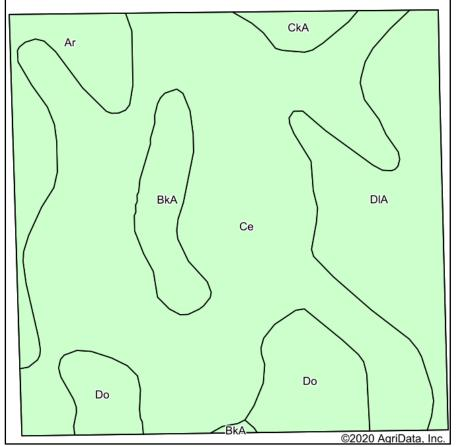
NI Not Inventoried Potential Waters of the US See NRCS CPA-O26E for definitions and additional info. Feet

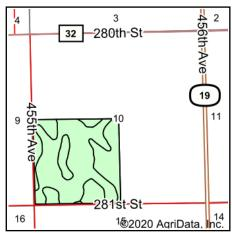
1,450





## **Soils Map**





State: South Dakota

County: Turner

Location: 10-98N-53W

Township: **Hurley**Acres: **158.14**Date: **8/27/2020** 







Soils data provided by USDA and NRCS.

Area S	Area Symbol: SD125, Soil Area Version: 22								
Code	Soil Description	Acres	Percent of field	Non-Irr Class *c	Irr Class *c	Productivity Index			
Се	Clamo clay, gravelly substratum	91.24	57.7%	IVw		61			
DIA	Delmont-Enet loams, high precipitation, 0 to 2 percent slopes	28.11	17.8%	IIIs		50			
Do	Dimo clay loam	14.66	9.3%	lls		72			
Ar	Arlo clay loam	12.90	8.2%	IVw		46			
BkA	Blendon fine sandy loam, cool, 0 to 3 percent slopes	8.53	5.4%	lls	lle	0			
CkA	Clarno-Crossplain-Davison complex, 0 to 2 percent slopes	2.70	1.7%	llc		82			
Weighted Average									

<sup>\*</sup>c: Using Capabilities Class Dominant Condition Aggregation Method Soils data provided by USDA and NRCS.

**FARM: 738** 

South Dakota U.S. Department of Agriculture

Farm Service Agency

**Prepared:** 9/17/20 3:56 PM **Crop Year:** 2020

Turner
Report ID: FSA-156EZ

**Abbreviated 156 Farm Record** 

**Page:** 1 of 2

DISCLAIMER: This is data extracted from the web farm database. Because of potential messaging failures in MIDAS, this data is not guaranteed to be an accurate and complete representation of data contained in the MIDAS system, which is the system of record for Farm Records.

Operator Name Farm Identifier

Farms Associated with Operator:

ARC/PLC G/I/F Eligibility: Eligible

CRP Contract Number(s): None

RP Contract N	lumber(s): None									
Farmland	Cropland	DCP Cropland	WBP	WRP	EWP	CRP Cropland	GRP	Farm Status	Number of Tracts	
158.14	158.14	158.14	0.0	0.0	0.0	0.0	0.0	Active	1	
State Conservation	Other Conservation	Effective DCP Cropland	Double Cropped	MPL/FW		ative Sod				
0.0	0.0	158.14	0.0	0.0	(	0.0				
				ARC/F	PLC					
PLC ARC-CO		ARC-IC		PLC-Default		ARC-CO-Defau	lt	ARC-IC-Default		
NONE	E	NONE		CORN , SOYBN		E	NONE		NONE	
		ise		PLC	CCC-505					
Prop	Acre	Acreage		rield C	RP Reduction	on				
ORN	11	115.5		140 0.0						
SOYBEANS	1'	42.6		29	0.0					

Tract Number: 1120 Description SW 10 98 53

158.1

FSA Physical Location: Turner, SD ANSI Physical Location: Turner, SD

**BIA Range Unit Number:** 

**Total Base Acres:** 

HEL Status: NHEL: no agricultural commodity planted on undetermined fields

Wetland Status: Wetland determinations not complete

WL Violations: None

Farmland	Cropland	DCP Cropland	WBP	WRP	EWP	CRP Cropland	GRP
158.14	158.14	158.14	0.0	0.0	0.0	0.0	0.0
State Conservation	Other Conservation	Effective DCP Cropland	Double Cropped		MPL/FWP	Native Sod	
0.0	0.0	158.14	0.0		0.0	0.0	

Crop	Base Acreage	PLC Yield	CCC-505 CRP Reduction
CORN	115.5	140	0.0
SOYBEANS	42.6	29	0.0
Total Base Acres:	158.1		

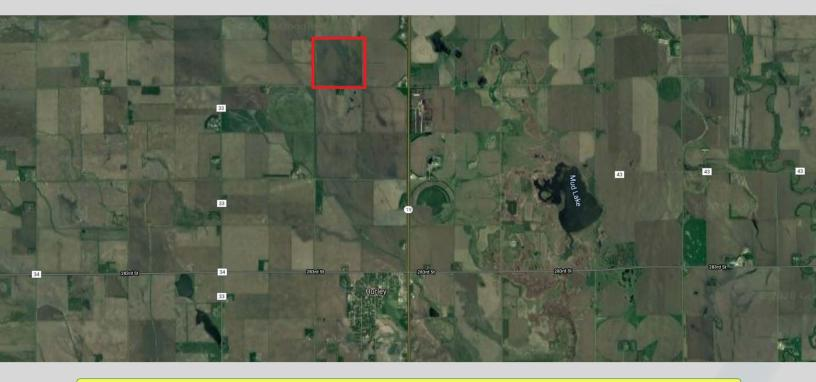
Owners: SHERARD, EVELYN

## Notes

# **Turner County**

## 160 ACRES HURLEY TOWNSHIP

From Hurley, SD go 2 miles north to 281th St. and ½ mile west or from Parker, SD go approx. 6 miles south on SD Hwy 19 & ½ mile west.



Cash Sale with 15% nonrefundable down payment on sale day and the balance due on or before December 18, 2020. A warranty deed will be provided. Title insurance will be utilized with the cost of an Owner's Policy split 50/50 between the buyer and seller. New buyer will receive full possession for the 2021 Crop Year. Seller will credit the buyer at closing for all 2020 RE Taxes due in 2021. New buyer to pay all subsequent taxes thereafter. Property is sold subject to any easement of record and a title commitment will be available to review upon request. Wieman Land & Auction Co., Inc. is representing the sellers in this transaction.

Wednesday
October 14th
at 10:30 AM



44628 SD HWY 44, MARION SD WIEMANAUCTION.COM

PHONE: 800-251-3111 FAX: 605-648-3102

"WE SELL THE EARTH AND EVERYTHING ON IT!"