

230 Acres!

All tillable, highly productive land being offered in 3 tracts!



Wednesday November 25th at 1:30 PM



230 ACRES UNIMPROVED FARMLAND DAVISON COUNTY

AUCTION

To settle the estate, we will offer the following farmland at public auction in the American Legion Building on Main Street in Parkston SD on

WEDNESDAY, NOVEMBER 25TH 1:30 PM TRACT # 1 80 ACRES

This tract is located from Dimock Cheese, Dimock SD, 1½ North, 2 West and 1½ North This choice tract consists of 80 acres (+ / -) of unimproved farmland. The FSA Office indicates that it is all tillable. The predominate soil types are Houdek-Stickney Complex and Tetonka Silt Loam and it has a 74.3 soil productivity rating. The land lays very level and has excellent eye appeal. This is a choice, productive tract that would make an excellent add on unit for farmer or investor. The annual real estate taxes are \$1404.00. We invite you to examine this tract at your convenience. It had soybeans on it for 2020. Legal: The S½ of the NE ¼ of Section 29-101-60, Davison County, South Dakota

TRACT # 2 150 ACRES

This tract is located from Dimock Cheese, Dimock SD, 1 ½ North, 2 West, 1 North & ½ West This tract consists of 150 acres (+ or -) of unimproved farmland. The FSA Office reports that this tract is all tillable, but can 5-10 acres that is hard to farm in wet years. The predominate soil types are Houdek-Stickney Complex and Tetonka Silt Loam and it has a 74.8 soil productivity rating. This is a choice, highly productive, level tract of land. This tract has excellent access to the property and it had soybeans on it for 2020 crop year. This would make an excellent add on unit for farmer or investor. The annual real estate taxes are \$2563. We invite you to examine this land at your convenience.

Legal: The SW ¼ except Weiss Tract # 1 in Section 29-101-60, Davison County, South Dakota

TRACT # 3 230 ACRES

This is a combination of Tracts 1 & 2

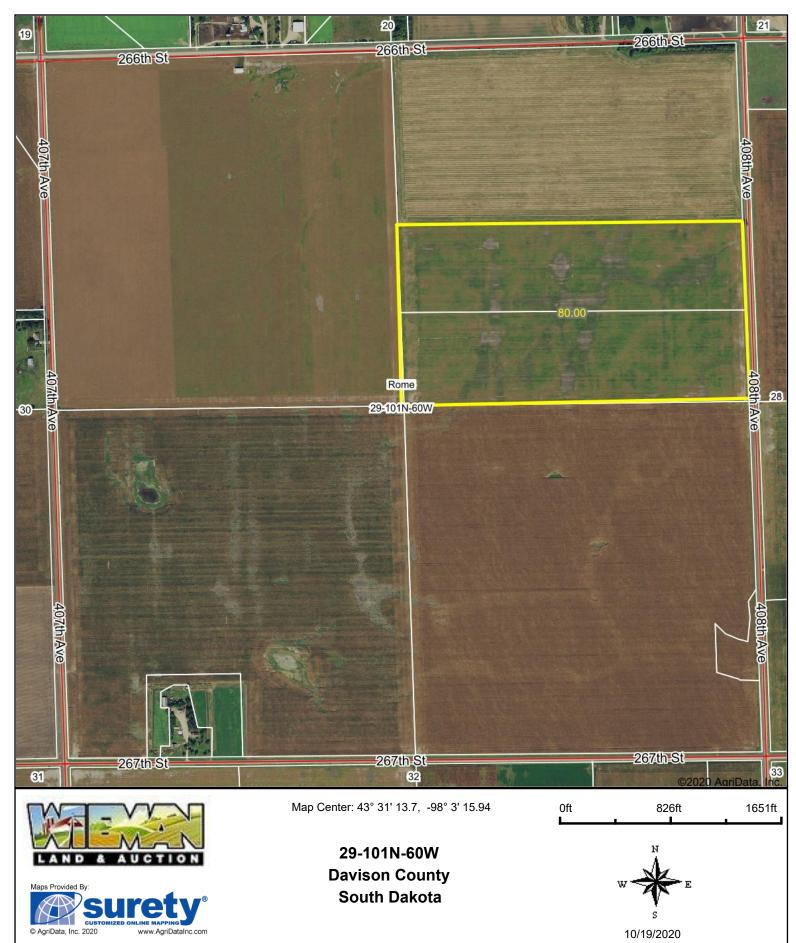
TERMS: Cash Sale with a 15% downpayment the day of the sale and the balance on January 15, 2021. Title Insurance will be utilized with the cost split 50/50 between buyer and seller. A Warranty Deed will be provided. Possession granted upon final settlement for the 2021 crop year. All 2019 & 2020 RE Taxes paid by the seller. Sold subject to confirmation by the POA. Wieman Land & Auction Co., Inc. is representing the sellers in this transaction. Sorry no buyer brokerage offered on this auction.

For pictures, drone footage and info packet, visit our website at wiemanauction.com or call 800-251-3111 and we will send one to you.

HEIRS OF ANNA WEISS LEROY WEISS, POA

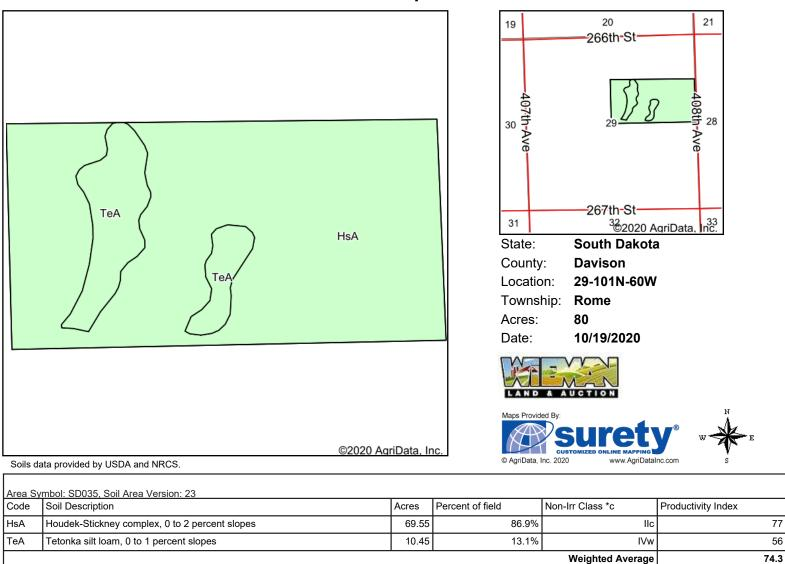
Wieman Land & Auction Co., Inc. Marion SD 800-251-3111 Rich, Kevin, Mike, Ryan & Derek Wieman and Nathan Timmermans & Ron Leitheiser, RE Brokers Braley Law Office Michael Braley Parkston SD 605-928-7958

Aerial Map



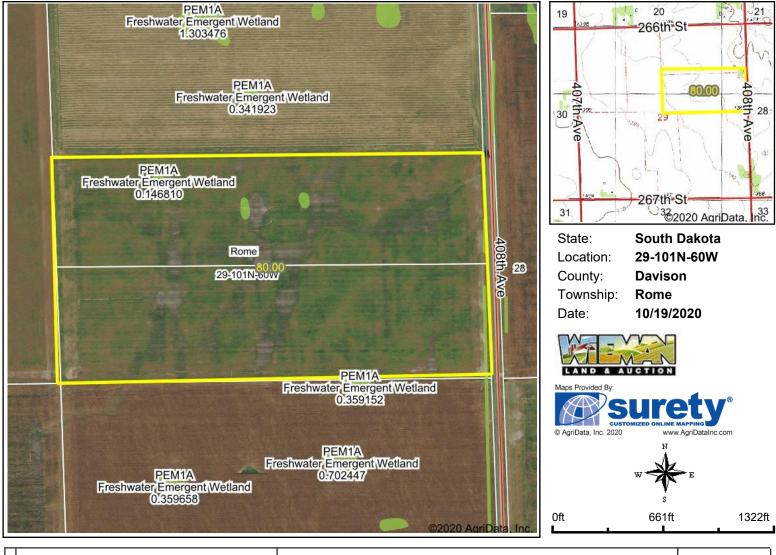
Field borders provided by Farm Service Agency as of 5/21/2008

Soils Map



*c: Using Capabilities Class Dominant Condition Aggregation Method Soils data provided by USDA and NRCS.

Wetlands Map



Classification Code	Туре	Acres
PEM1A	Freshwater Emergent Wetland	0.41
PEM1Cx	Freshwater Emergent Wetland	0.33
	Total Acres	0.74

Data Source: National Wetlands Inventory website. U.S. Dol, Fish and Wildlife Service, Washington, D.C. http://www.fws.gov/wetlands/

Tract 1





		FARM:	4749						
South Dakota	U.S. Department of Agriculture	Prepared:	11/4/20 11:29 AM						
Davison	Farm Service Agency	Crop Year:	2021						
Report ID: FSA-156EZ	Abbreviated 156 Farm Record	Page:	1 of 3						
DISCLAIMER: This is data extracted from the web farm database. Because of potential messaging failures in MIDAS, this data is not guaranteed to be an accurate and complete representation of data contained in the MIDAS system, which is the system of record for Farm Records.									
Operator Name	Farm Identifier		Recon Number						

2018 - 31 Farms Associated with Operator: ARC/PLC G/I/F Eligibility: Eligible CRP Contract Number(s): None DCP CRP Farm Number of WRP Tracts Farmland Cropland Cropland WBP EWP Cropland Status GRP 3 226.09 226.09 226.09 0.0 0.0 0.0 0.0 0.0 Active State Double Native Other Effective Conservation Cropped Conservation **DCP Cropland** MPL/FWP Sod 0.0 226.09 0.0 0.0 0.0 0.0 ARC/PLC ARC-IC-Default PLC ARC-CO ARC-IC PLC-Default **ARC-CO-Default** NONE CORN, SORGH, NONE NONE NONE NONE SOYBN

Сгор	Base Acreage	PLC Yield	CCC-505 CRP Reduction
CORN	87.0	127	0.00
GRAIN SORGHUM	1.2	52	0.00
SOYBEANS	110.2	28	0.00
Total Base Acres:	198.4		

Tract Number: 2067

L

Description G13 SW 29 101 60 LESS IT1

FSA Physical Location : Davison, SD ANSI Physical Location: Davison, SD

BIA Range Unit Number:

HEL Status: NHEL: no agricultural commodity planted on undetermined fields

Wetland Status: Wetland determinations not complete

WL Violations: None

Farmland	Cropland	DCP Cropland	WBP	WRP	EWP	CRP Cropland	GRP
145.65	145.65	145.65	0.0	0.0	0.0	0.0	0.0
State Conservation	Other Conservation	Effective DCP Cropland	Double Cropped		MPL/FWP	Native Sod	
0.0	0.0	145.65	0.0		0.0	0.0	

Crop	Base Acreage	PLC Yield	CCC-505 CRP Reduction
CORN	55.7	127	0.00
GRAIN SORGHUM	1.2	52	0.00

		FARM:	4749
South Dakota	U.S. Department of Agriculture	Prepared:	11/4/20 11:29 AM
Davison	Farm Service Agency	Crop Year:	2021
Report ID: ESA	Abbreviated 156 Farm Record	Page:	2 of 3

Report ID: FSA-156EZ

DISCLAIMER: This is data extracted from the web farm database. Because of potential messaging failures in MIDAS, this data is not guaranteed to be an accurate and complete representation of data contained in the MIDAS system, which is the system of record for Farm Records.

Crop	Base Acreage		PLC Yield	CCC-505 CRP Reduction
SOYBEANS	5 70.5		28	0.00
Total Base	Acres: 127.4			
Owners: WEISS, ANN	A			
Other Producers:				
N		-		

Tract Number: 2196 Description G13 S S NE 29 101 60	
---	--

FSA Physical Location : Davison, SD

ANSI Physical Location: Davison, SD

BIA Range Unit Number:

HEL Status: NHEL: no agricultural commodity planted on undetermined fields

Wetland Status: Tract contains a wetland or farmed wetland

WL Violations: None

	0				E14/D	CRP	000
Farmland	Cropland	DCP Cropland	WBP	WRP	EWP	Cropland	GRP
41.02	41.02	41.02	0.0	0.0	0.0	0.0	0.0
State Conservation	Other Conservation	Effective DCP Cropland		Double Fopped	MPL/FWP	Native Sod	
0.0	0.0	41.02		0.0	0.0	0.0	
Сгор	Base Acrea		PLC Yield Cl	CCC-505 RP Reduction			
CORN	15.6		127	0.00			
SOYBEANS	19.9		28	0.00			
Total Base	Acres: 35.5						
Owners: WEISS, ANN/	4						
Other Producers:						٦	

		FARM: 4749
South Dakota	U.S. Department of Agriculture	Prepared: 11/4/20 11:29 AM
Davison	Farm Service Agency	Crop Year: 2021
	Abbreviated 156 Farm Record	Page: 3 of 3

DISCLAIMER: This is data extracted from the web farm database. Because of potential messaging failures in MIDAS, this data is not guaranteed to be an accurate and complete representation of data contained in the MIDAS system, which is the system of record for Farm Records.

Tract Number: 2197 Description G13 N S NE 29 101 60

FSA Physical Location : Davison, SD Al

ANSI Physical Location: Davison, SD

BIA Range Unit Number:

HEL Status: NHEL: no agricultural commodity planted on undetermined fields

Wetland Status: Tract contains a wetland or farmed wetland

WL Violations: None

Farmland	Cropland	DCP Cropland	WBF	, ,	NRP	EWP	CRP Cropland	GRP
39.42	39.42	39.42	0.0		0.0	0.0	0.0	0.0
State Conservation	Other Conservation	Effective n DCP Croplan	d	Double Cropped		MPL/FWP	Native Sod	
0.0	0.0	39.42		0.0		0.0	0.0	
Сгор	Bas Acre		PLC Yield	CCC-505 CRP Reductio	'n			
CORN	15.	7	127	0.00				
SOYBEANS	i 19.	8	28	0.00				
Total Base	Acres: 35	.5						
Owners: WEISS, ANN	A							
Other Producers:		<u>.</u>						

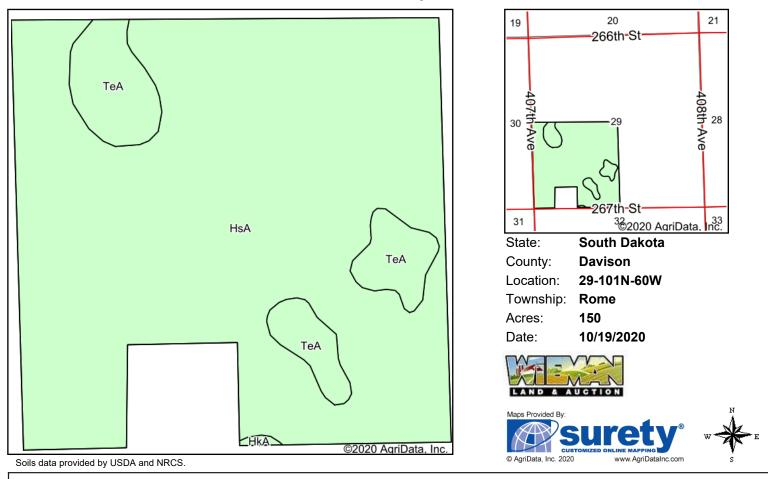


Aerial Map



Field borders provided by Farm Service Agency as of 5/21/2008

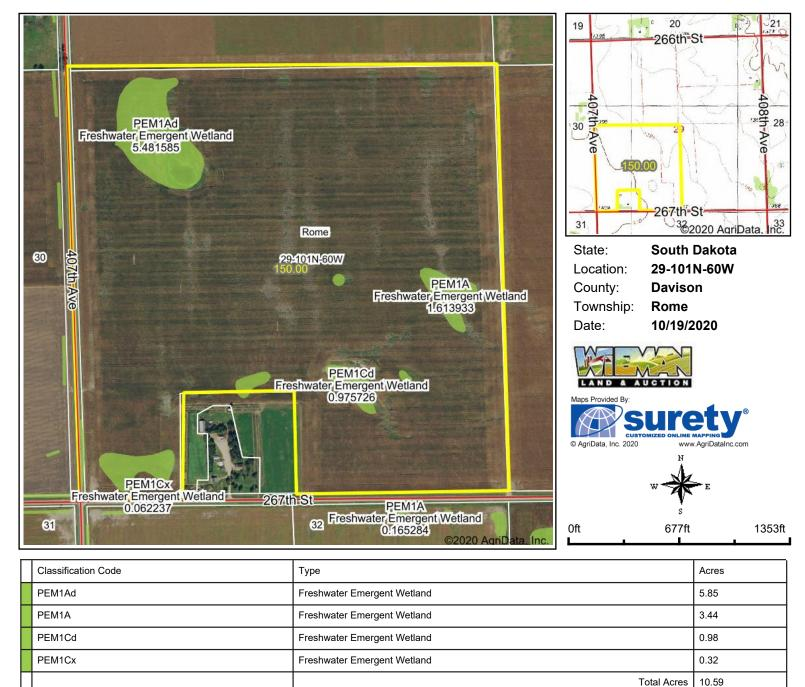
Soils Map



Area Sy	Area Symbol: SD035, Soil Area Version: 23									
Code	Soil Description	Acres	Percent of field	Non-Irr Class *c	Productivity Index					
HsA	Houdek-Stickney complex, 0 to 2 percent slopes	133.89	89.3%	llc	77					
TeA	Tetonka silt loam, 0 to 1 percent slopes	15.83	10.6%	IVw	56					
HkA	Houdek-Prosper loams, 0 to 2 percent slopes	0.28	0.2%	llc	88					
	74.8									

*c: Using Capabilities Class Dominant Condition Aggregation Method Soils data provided by USDA and NRCS.

Wetlands Map



Data Source: National Wetlands Inventory website. U.S. Dol, Fish and Wildlife Service, Washington, D.C. http://www.fws.gov/wetlands/

Tract 2





NOTES



230 ACRES!

Auction will be held at the American Legion Building - Main St, Parkston SD



TERMS: Cash Sale with a 15% downpayment the day of the sale and the balance on January 15, 2021. Title Insurance will be utilized with the cost split 50/50 between buyer and seller. A Warranty Deed will be provided. Possession granted upon final settlement for the 2021 crop year. All 2019 & 2020 RE Taxes paid by the seller. Sold subject to confirmation by the POA. Wieman Land & Auction Co., Inc. is representing the sellers in this transaction. Sorry no buyer brokerage offered on this auction.
 For pictures, drone footage and info packet, visit our website at wiemanauction.com or call 800-251-3111 and we will send one to you.

Wednesday November 25th at 1:30 p.m.



44628 SD HWY 44, MARION SD WIEMANAUCTION.COM "WE SELL THE EARTH AND

PHONE: 800-251-3111 FAX: 605-648-3102

"WE SELL THE EARTH AND EVERYTHING ON IT!"